

Land Information Memorandum

L230329

Application

Yoursection FV LtdNo.L230329Yoursection FV LimitedApplication date2/03/23PO Box 9301Issue date13/03/23Tower JunctionPhone021 341 363

Christchurch 8149 Fax -

Property

Valuation No. 2405514301

Location Lincoln Rolleston Road Legal Description Lot 1 DP 568976

Owner Yoursection FV Limited

Area (hectares) 10.0000

The certificate of title submitted with this application, shows easements, covenants, encumbrances or caveats registered on the title, for further information a copy of these can be obtained from Land Information New Zealand 112 Tuam Street.

Rates

Rateable Value

The date of Selwyn's last General Revaluation was 1/09/21. For further information please contact Council's Rates Department.

 Revaluation Year
 2021

 Land
 \$10,000,000

 Capital Value
 \$10,000,000

 Improvements
 \$ 0

Current Rates Year 2022 to 2023

Annual Rates \$8,206.80
Current Instalment \$2,051.70
Current Year - Outstanding Rates \$2,051.70
Arrears for Previous Years \$0.00
Next Instalment Due 15/03/23

Next Revaluation Due 2024.

The rates listed for this property are correct as at the date of this report being issued.

If this property is vacant land, and the applicant intends building a house or making other improvements, additional rates and charges will be added. Such rates and charges are for the operation of the District libraries, local community centre and recreation reserves, sewerage and water systems and refuse collections and recycling.

If a ratepayer in the district purchases additional properties, that ratepayer maybe eligible for certain rating exemptions due to multiple ownership. The exemptions would only apply to uniform library charges on bare land blocks and an exemption from the uniform annual general charge if contiguous or same use land is purchased.

Please contact the Councils rates team if you require clarification on 0800 SELWYN (735 996).

Note: Rates are charged in four equal instalments for the period commencing 1 July and ending 30 June each year.

Planning/Resource Management

Operative District Plan Zoning:

Living Z

The Council has undertaken a review of the Operative District Plan and through this process it has developed a Proposed District Plan which provides clear objectives, policies and rules to manage the effects of land use activities on the environment, but also sets a clear direction for our district's development and reflects our communities' needs and expectations. It also incorporates any changes in legislation, national and regional policy statements, environmental standards and other regulations.

As a result, some of the Proposed rules apply from the date of notification – 5 October 2020. These are generally rules that relate to the thigs we look after, like listed historic notable trees, Sites and Areas of Significance to Māori, indigenous biodiversity and provisions associated with protecting the natural character of surface water bodies. In some cases, resource consent may be required under either or both the operative and proposed district plans.

Variation 1 amends the Proposed District Plan in response to the Resource Management (Enabling House Supply and Other Matters) Amendment Act 2021, which requires Council to adopt Medium Density Residential Standards (MDRS) in Rolleston, Lincoln and Prebbleton. The affected areas are shown on the Proposed District Plan maps as a new Medium Density Residential Zone (MRZ).

Some of the provisions in Variation 1 to the Proposed District Plan have immediate legal effect from the date of notification – 20 August 2022.

Your current property zoning may also change as a result of the District Plan Review and the bulk and location requirements for your zone may also change, therefore we recommend you read the Proposed District Plan in full to see what the potential impacts may be.

The Proposed District Plan can be viewed in ePlan format at:

www.selwyn.govt.nz/proposedplan

Alternatively a summary guide which outlines the key changes between the Proposed and Operative plans and more information about the District Plan Review process can be found at:

www.selwyn.govt.nz/districtplanreview

Please note this information is subject to change following the close of submissions and decisions/appeals

Please refer to this link https://eplan.selwyn.govt.nz/review/default.html#Rules/0/217/1/0/0 for relationship between spatial layers.

3/09/21 Resource Consent 215692

To Undertake A Two Lot Subdivision. L/U 215693

Section 224 Issued 3/11/21

Granted By Local Authority Officer 28/09/21

3/09/21 Resource Consent 215693

Consent Is Sough Under The Nes. S/D Rc215692

Decision Notified 28/09/21

Granted By Local Authority Officer 28/09/21

Resource Consent Pc200075

Rezone Approximately 24.7 Hectares Of Rural Inner Plains Zoned Land To Living Z At

Rolleston.

Plan Change Operative 7/09/22 Granted By Council 13/04/22

Resource Consent R301583

The Extraction & Screening Of Shingle To A Depth Of 8 Metres

Further Information Required 1/05/95

Planning Notes

The information provided on this LIM has come from the information lodged against the property file/information and GIS at the time of processing. Please note that the resource consents, fill certificates and other relevant property files listed are based on what is available on our general property information, and that there may be other documents for the property which have not yet been added to the property record.

Resource Consents often contain a multitude of information and reports that are not ordinarily separately referenced or included in the LIM itself. Information identifying each (if any) special feature or characteristic of the land concerned, including but not limited to potential erosion, falling debris, subsidence, slippage, alluvion, or inundation, or likely presence of hazardous contaminants.

Preliminary Site Investigation Reports, Detailed Investigation Site Reports and Geotechnical Reports are submitted as part of the subdivision Resource Consent Process it is not likely to be currently of relevance in relation to the "land concerned", otherwise it would be elsewhere noted on the LIM to the extent any issues still apply following subdivision).

Any resource applications or consents that may contain information relating to the land which is not otherwise included in the LIM, including Geotechnical, Environmental and other expert reports, can be obtained via Selwyn District Council Information Management team on information.management@selwyn.govt.nz

PDP Zonings: GRUZ

MRZ: MRZ - NILE

There is a consent notice on the Certificate of Title to this property.

Reference: Plains Flood Management Overlay

The District Plan Review has considered the potential effects of Natural Hazards such as flooding, tsunami, wildfire and geotechnical hazards such as land instability, liquefaction and fault lines on properties across the District. This property is identified by the Proposed District Plan as being located within a Natural Hazard Overlay. For further information visit https://apps.canterburymaps.govt.nz/SelwynNaturalHazards/ or contact the duty planner on 0800 SELWYN (0800735996).

Reference: Liquefaction Unlikely Overlay

The District Plan Review has considered the potential effects of Natural Hazards such as flooding, tsunami, wildfire and geotechnical hazards such as land instability, liquefaction and fault lines on properties across the District. This property is identified by the Proposed District Plan as being located within a Natural Hazard Overlay. For further information contact the duty planner on 0800 SELWYN (0800735996).

Property on LLUR.

PC75.

Building

There are no known buildings sited on this property at the time of issuing this report

Buildings erected prior to 1965 may not have a building permit record or had inspections carried out.

All building products and materials have a designed life, and must be maintained in accordance with the manufacturer's specifications.

In the case of building permits and building consents no further inspections have been carried out by the council since these structures were completed.

Any concerns of this nature should be referred to an organization that carries out property checks or the product manufacturers.

Schedule 1 Exempt Building Work

Under section 42A of the Building Act 2004 building owners can carry out certain types of building work specified in Schedule 1 of the Building Act 2004 without need to obtain building consent approval. Where Council holds any information provided by a property owner in relation to exempt works undertaken on the property it is important to note that Council do not check or review the documentation for compliance, it is simply filed for record keeping purposes and not to satisfy any statutory obligation. Any information held of this nature has been provided at Councils discretion under Section 44A (3) of the Local Government Official Information and Meetings Act 1987 without any representation or warranty.

Services

Water The Council Water Supply is not available

Own potable water supply required

For those properties not connected to a Council reticulated water supply, it is encouraged that the quality of the domestic water supply be regularly tested to ensure that it is to a potable standard. If the same water supply is also used for irrigation or stock water, check that there is a backflow protection device to prevent any contamination of water supply.

Sewer The Council Sewer Scheme is not available

On-site sewage treatment and disposal

The property is not serviced through Council sewer network. Any onsite waste water treatment or changes to it will require Environment Canterbury consent.

If there is an existing domestic onsite wastewater treatment system on this property, the owner is responsible for ensuring regular maintenance and servicing is carried to ensure it continues to function satisfactorily.

Any new or replacement of domestic onsite wastewater treatment system will need to meet the requirements of Rule 5.8 of the Canterbury Land and Water Regional Plan to be considered a permitted activity and will require a building consent from Selwyn District Council prior to installation.

Any property with onsite sewage treatment and disposal, animal effluent disposal or water extraction for irrigation may have or require consent from Environment Canterbury and may require consent from the surrounding properties for a variety of discharges. This could have an adverse effect on the neighbouring property in relation to odour, potable water supply quality, or be of a general nuisance factor.

Information regarding what consents have been granted for this or surrounding properties can be obtained by contacting the issuing authority Environment Canterbury.

Land used to dispose of waste or to spread effluent or treated sewage, may be contaminated due to the concentrations or mix of material deposited onto the land over time. If any soil tests have been carried out, please forward a copy to the Council in order for the records to be updated.

For those properties not connected to a Council reticulated sewer system, it is important that the effluent system is regularly checked and maintained. You should also be aware of the limits on what can and should not be disposed of through these systems. Any concerns should be referred to an organization that carries out checks and maintenance or to the product manufacturers.

Stormwater Disposal to be determine with new subdivision. Please contact the Asset Department for more information

This property may be located within an area covered by Environment Canterbury stormwater consent. It is the responsibility of the property owner to contact Environment Canterbury customer services to ensure that any activity undertaken on site complies with the relevant consent conditions.

Note – the above describes the current roof water disposal type and does not reflect the future situation, which should be determined as part of the subdivision (if applicable). For more information please contact Council.

If you have any questions about the Water, Sewage or Stormwater information above please contact the Selwyn District Council Water Department at 0800 SELWYN or contactus@selwyn.govt.nz

Kerbside Waste Collections Council refuse, organic and recycling collection is available on Wednesday.

The Council provides refuse and recycling collection services for most residential and rural residential properties where these properties occur alongside maintained public roads. Private roads and Right of Ways (as maybe referenced in the Transportation Notes pertaining to this LIM) will not be directly serviced as these access ways are not usually of a sufficient standard to be used safely and efficiently by the collection vehicles. This could also apply to other public roads or streets that are narrow and/or have a lack of vehicle turning facilities. Rural and high country areas and settlements are not covered by regular collection services however localised refuse drop off facilities maybe available for use in specific areas. For further details and advice on refuse collection and recycling services as they may pertain to the property please phone the Council's Asset department on phone 3472 800.

Land and Building Classifications

Archaeological Sites: None known Historical Places: None known Historical Trees: None known

Land Notes: The flight paths for the Christchurch International Airport takes air traffic over this general area.

Land Notes: This property is located within the Lowes Road ODP Area (Appendix 34), or High Street Southbridge ODP Area (Appendix 45) or a Living Z Zone. All fencing on your property must comply with Rule 4.13 of the District Plan, which prevents the height of any fence between the front building façade and the street, or a private Right of Way or shared access (over which the allotment has legal access), exceeding 1 metre. For allotments with frontage to more than one road, any fencing on the secondary road boundary is to be no higher than 1.8m. Side boundary fences must drop down to a maximum of 1m in height at least 3 metres back from the front boundary. If you fencing proposal does not comply with the maximum heights specified a resource consent will be required.

Land Notes: This property is within the area encompassed by the 2007 Christchurch, Rolleston and Environs Transportation Study (CRETS). The published Strategy outlines a range of strategic transportation initiatives to cater for long term growth in this area of the District. This includes the upgrading of existing roads and the provision of new roads which may affect private property. Further information on this Study can be viewed on the Councils website www.selwyn.govt.nz under "Transportation and Roading".

Land Notes: This property is located within the area encompassed by the Greater Christchurch Urban Development Strategy (UDS). The UDS is a joint initiative to plan and manage the growth of the Greater Christchurch Region over the next 35 years and is a partnership between the Christchurch City Council, Environment Canterbury, the Waimakariri District Council, Selwyn District Council, and Waka Kotahi NZ Transport Agency.

The Selwyn District Council is developing several strategic documents that seek to implement the UDS that may have an impact on this property in the future. Further information on Council projects can be found on the Council's website www.selwyn.govt.nz or by contacting the planning department on 0800 SELWYN (0800735996)

Land Notes: Council holds the following reports

- 08/2022 Detailed Site Investigation Report from Momentum Environmental ltd
- 25/11/2020 Geotech Report from Miyamoto

Please contact our Information Management Team at <u>Information.Management@selwyn.govt.nz</u> for further information.

Listed Land Use Register (LLUR):

Hazardous activities and industries involve the use, storage or disposal of hazardous substances. These substances can sometimes contaminate the soil. Environment Canterbury identifies land that is used or has been used for hazardous activities and industries. This information is held on a publicly available database administered by Environment Canterbury called the Listed Land Use Register (LLUR). The Selwyn District Council may not hold information that is held on the LLUR, therefore, it is recommended that you check Environment Canterbury's online database at www.llur.ecan.govt.nz.

Residential Swimming Pool

No pool registered to this property.

Land Transport Requirement

Lincoln Rolleston Road is a formed and sealed arterial road maintained by Selwyn District Council.

This property maybe effected by proposed roading and access changes relating to the Waka Kotahi NZ Transport Agency Rolleston Flyover and State Highway Access Improvement Project. Further information and contact details can be found at www.nzta.govt.nz/rollestonflyover

Special Land Features

	NZS3604:2011	AS/NZS1170:2002
Wind Region	Α	A7
Snow Zone	N4	N4 Sub-Alpine
Earthquake	Zone: 2	Z Factor: 0.3
Approximate Altitude (Amsl)	39 M	-
Exposure Zone	В	-

Exposure Zone Descriptions

Zone B: Low

Inland areas with little risk from wind blown sea-spray salt deposits

Zone C: Medium

Inland coastal areas with medium risk from wind blown sea-spray salt deposits. This zone covers mainly coastal areas relatively low salinity. The extent of the affected area varies significantly with factors such as winds, topography and vegetation.

Zone D: High

Coastal areas with high risk wind blown sea-spray salt deposits. This is defined as within 500 m of the sea including harbours, or 100 m from tidal estuaries and sheltered inlets.

Flooding: Flood Management Area - 500 year event

The Council is undertaking a District Plan Review and through this process the Council has obtained and holds information showing that this property may be susceptible to flooding from the Selwyn River and/or in heavy rainfall events. The two reports are outlined below and can be found at https://apps.canterburymaps.govt.nz/SelwynNaturalHazards/:

ECan report R19/41 – Selwyn River/Waikirikiri floodplain investigation. The report identifies areas that may be affected by flooding from the Selwyn River/Waikirikiri.

DHI Water and Environment Ltd report – Regional Policy Statement Modelling for SDC – District Plan. The report identifies areas that may be affected by flooding in heavy rainfall events in the Selwyn District. For more information please contact the Selwyn District Council: phone: 0800 SELWYN (735 996), email contactus@selwyn.govt.nz or visit 2 Norman Kirk Drive, Rolleston.

Alluvion: None known Avulsion: None known Erosion: None known Land Fill: None known Slippage: None known

Ground Water Level: Less than 30 metres below ground

Soil Type: Templeton moderately deep fine sandy loam Eyre shallow silt loam

Liquefaction and Subsidence: Council does not hold site specific information on subsoil classifications or ground bearing capacities. Therefore the applicant will need to carry out site subsoil investigations to verify 'Good Ground' can be achieved on the site and to determine the subsoil classification in accordance with NZS1170. Verification of site investigation data will need to be submitted as part of the documentation for Building Consent.

The definition of 'Good Ground' can be found in the Definitions section of the NZ Building Code Handbook, and appropriate test methods are detailed in either NZS3604, or NZBC B1/VM4.

Licences/Environmental Health

No information located.

Network Utility Operators

Information related to the availability of supply, authorisations etc. (e.g. electricity or gas) can be obtained from the relevant Network Utility Operator.

Other Information

- 1. The applicant is advised that the Environment Canterbury may have other information in relation to this property including, but not limited to:
- a) Discharge consents.
- b) Well permits.
- c) Consents to take water.
- d) The existence of contamination and/or hazardous sites.
- e) Flooding.
- f) Clean air discharge compliance.

Further information may be obtained from Environment Canterbury by requesting a Land Information Request (LIR). To find out more contact the Environment Canterbury on 0800 ECINFO (0800 324 636) or at http://www.ecan.govt.nz/

2. The following further information is supplied on the basis set out in note 2 below.

Notes

- 1. The information supplied in the sections of this report, other than 'Other Information', is made available to the applicant pursuant to Section 44A(2) of the Local Government and Official Information Act 1987 by reference to Council files and records. No property inspection, or title search, has been undertaken. To enable the Council to measure the accuracy of this LIM document based on our current records we would appreciate your response should you find any information contained herein which may be considered to be incorrect or omitted. Please telephone the Council on 0800 SELWYN (375 996).
- 2. The information or documents supplied to the applicant and referred to in the 'Other Information' section of this report has been supplied to the Council by property owners, their agents and other third parties. That information is made available pursuant to section 44A(3) of the Local Government and Official Information Act 1987 on the basis that:
 - a) The information may be relevant to the purposes for which this report is obtained;
 - b) The Council does not warrant or represent the accuracy or reliability of the information. If the subject matter of that information is important to the applicant it is recommended that relevant professional advice should be taken before reliance is placed upon that information.
- 3. The information included in the LIM is based on a search of Council records only and there may be other information relating to the land which is unknown to the Council. Council records may not show illegal or unauthorised building or works on the property. The applicant is solely responsible for ensuring that the land is suitable for a particular purpose.

4. Schedule 1 Exempt Building Work

Building owners can carry out certain types of building work without needing to obtain a building consent. This exempt building work is listed in Schedule 1 of the Building Act 2004.

It is the owners' responsibility to ensure that any exempt building work done complies with the Building Code and fits within the provisions of the schedule before they carry out the work.


Please note that Council do not check or review documentation for compliance where information on exempt work has been provided by a property owner to Council. This information is simply filed for record keeping purposes and not to meet any statutory obligation.

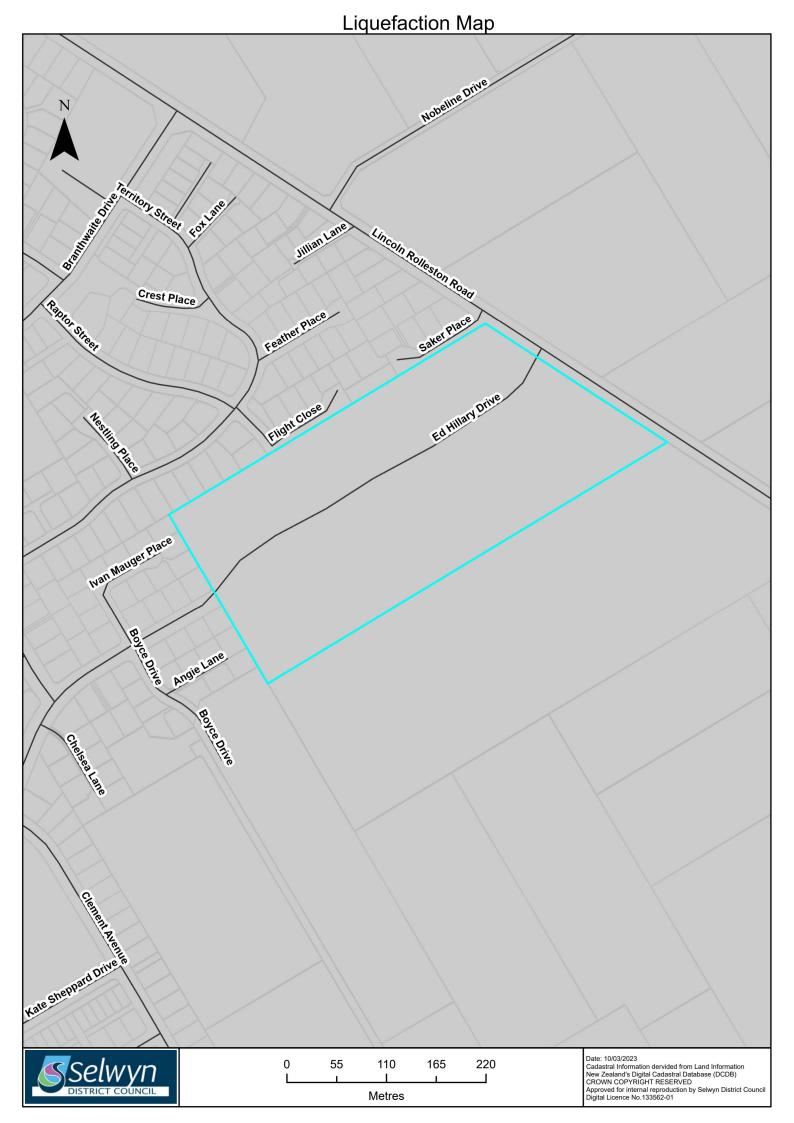
Any information of this nature held by Council has been provided at Councils discretion under Section 44A (3) of the Local Government Official Information and Meetings Act 1987 without any representation or warranty.

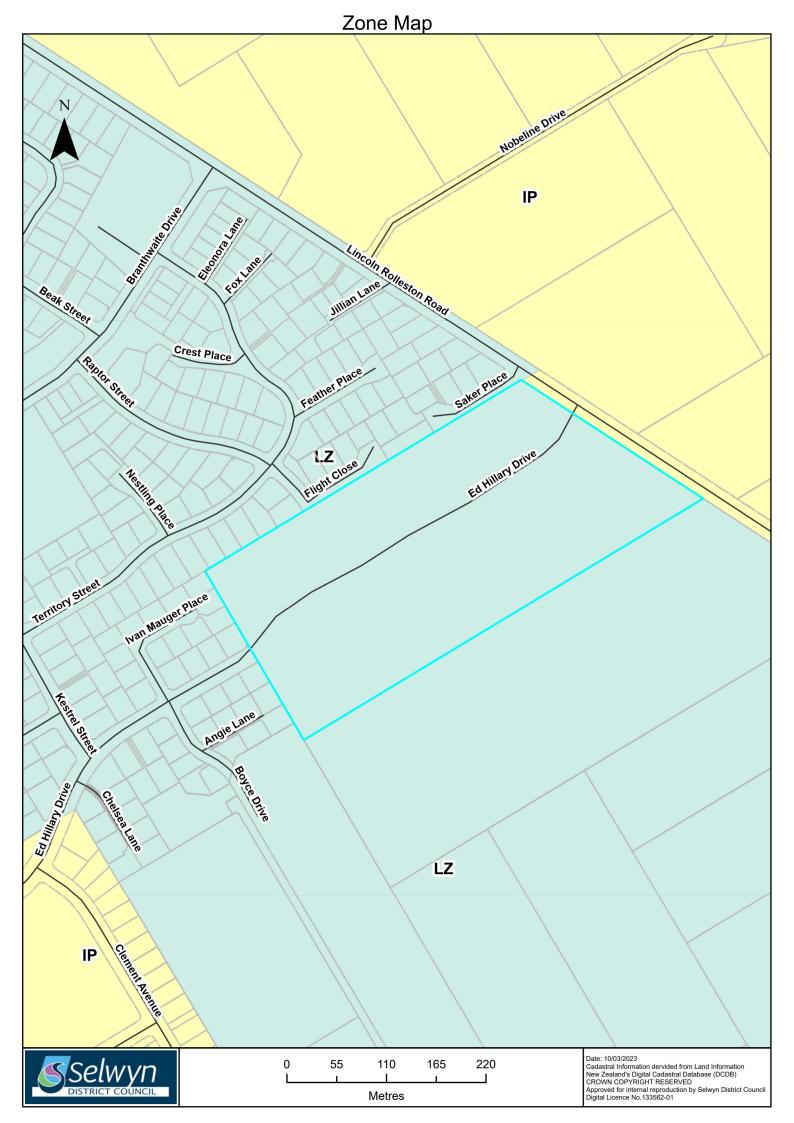
- 5. The Council has used its best endeavors to ensure that all information provided in this LIM report is correct and complete in all material respects. In the event that a material error or omission can be proven the Council's liability, whether in contract or in tort shall be limited to the fee paid to Council to obtain this report.
- 6. This information reflects the Selwyn District Council's current understanding of the site, which is based only on the information thus far provided to it and held on record concerning the site. It is released only as a copy of those records and is not intended to provide a full, complete or totally accurate assessment of the site. As a result the Council is not in a position to warrant that the information is complete or without error and accepts no liability for any inaccuracy in, or omission from, this information.
- 7. The information contained in this Land Information Memorandum is current at the date the memorandum is issued. Further relevant information may come into the Council's possession subsequent to the date of issue.

		Klewis	
Name:	Kate Lewis	/ Jems	Date: 13 March 2023

Legend







RESOURCE CONSENT INFORMATION

This document is one of three pages titled "Resource Consent Information" which should be read together.

- Because of the large number of resource consents only consents which fall within the red buffer as identified on the map have been included with this report.
- If further information is required please contact the Council's Planning Department Phone Direct 03 3472 868.
- Every effort is made by the Council to identify resource consent in proximity to the property subject to this LIM application. However, it is suggested that a site inspection be undertaken by prospective purchasers to identify any land uses of interest. These may include uses which have existing use rights or other uses which are permitted under the Council's District Plan.

Resource Consent Status Codes:

GHP Granted by Hearing

GEC Granted by Environment Court

GDEL Granted by Delegation

GCOM Granted by Commissioner

DCOM Declined by Commissioner

DHP Declined by Hearing

WD Withdrawn application

AP Approved

DC Declined

Blank No decision issued

DN Decision Notified

ADN Appeal Decision Notified

AE Appeal expiry

AEC Appeal Heard by Environment

AN Abatement Notice

AR Appeal received

ARI Application returned incomplete

AWD Appeal withdrawn

CC Cancelled

CCI Certificate Compliance Issued

D37 Deferred under s.37

D37E s.37 deferral ends

D91 Deferred under s.91

D91E s.91 deferral ends

ECDN Environment Court Decision notified

FI Further Information

FICR Further Information request - no clock restart

FR Formally received

HD Hearing Date

HH Hearing held

INV Invoiced

IR Information received

LAPS Lapsed

LD Lodged

LN Limited Notified

LS Lapsed

ODN Objection decision notified

OH On Hold

OR Objection received

PA Pre- application

PN Publically notified

PS Process suspended

RAD Recommendation adopted by Council

RRA Recommendation to required authority

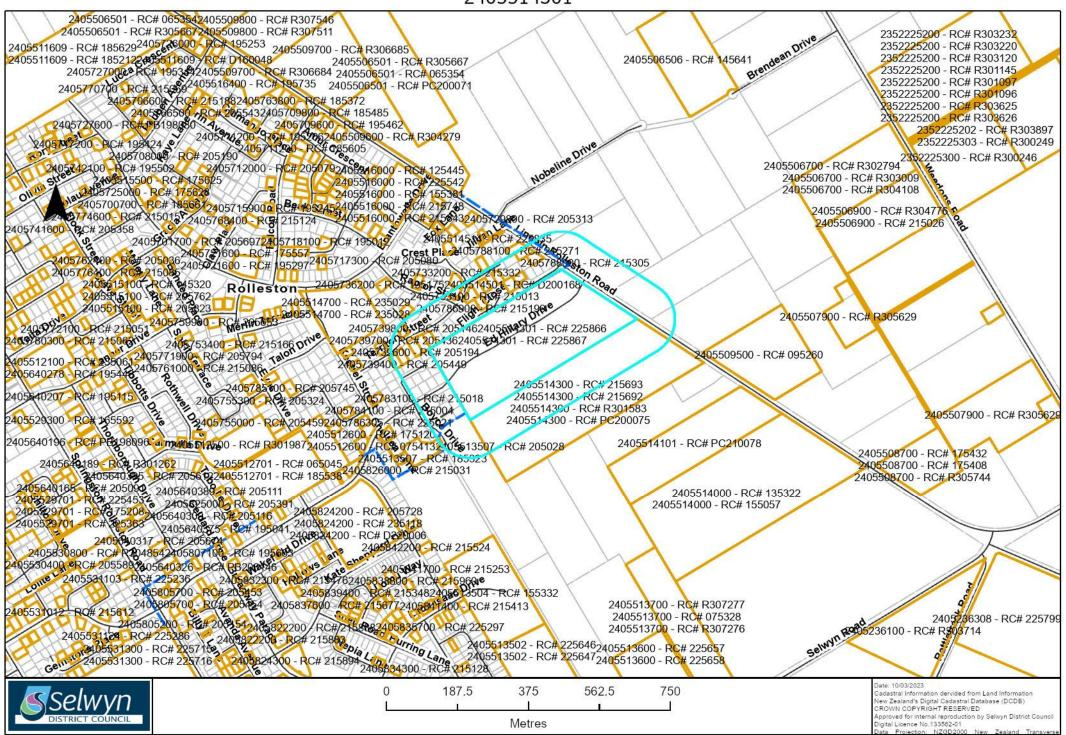
S223 Section 223

S224 Section 224

SC submissions closed


WAR Written Approval Requested

WARE Written Approvals Received



Assessment_ID	RC Number	Proposal	Decision Date
2405513507	185323	To undertake earthworks exceeding the maximum volume permitted. NES. S/D185322	2018-08-15
2405513507	205028	VARIATION – To change conditions of resource consent RC185322 to defer service connections.	2020-02-14
2405514300	PC200075	Rezone approximately 24.7 hectares of Rural Inner Plains zoned land to Living Z at Rolleston.	2022-04-13
2405514300	R301583	THE EXTRACTION & SCREENING OF SHINGLE TO A DEPTH OF 8 METRES	
2405514300	215692	To undertake a two lot subdivision. L/U 215693	2021-09-28
2405514300	215693	Consent is sough under the NES. S/D RC215692	2021-09-28
2405514301	225866	To undertake a subdivision to create 57 residential lots and ri cancel a consent notice (Stages 1-6) - LU RC225867	2023-02-16
2405514301	225867	For earthworks exceeding the maximum volume and for roading formation non- compliances. SD RC225866	2023-02-16
2405514501	D200168	To designate land as SDC-160 Rolleston (S) Flight Close Wastewater Pump Station purposes.	
2405732700	195437	To construct a vehicle crossing in a non-complying position	2019-08-05
2405732900	195474	To construct a four bedroom dwelling with attached garage and a vehicle crossing in a non-complying position	2019-09-01
2405733100	215013	To erect a non-compliant fence	2021-01-22
2405733200	215332	To construct a non-complying fence	2021-06-01

2405735600	195666	To construct a vehicle crossing in a non-complying position	2019-10-29
2405738100	205773	To construct a vehicle crossing with more than 1m distance but less than 7m to the neighbouring vehicle crossing.	2020-12-22
2405739300	195721	To construct a vehicle crossing in a non-complying position in relation to an existing vehicle crossing.	2019-12-03
2405739400	205449	To construct a vehicle crossing in a non-complying position in relation to an existing vehicle crossing	2020-08-12
2405739600	205194	To construct a vehicle crossing within the required setback from an intersection.	2020-04-29
2405739700	205436	To establish a vehicle crossing in a non-complying position in relation to an intersection an adjoining crossing.	2020-08-11
2405739800	205146	To construct a vehicle crossing in a non-complying position in relation to an existing vehicle crossing.	2020-04-06
2405786900	215308	To erect a dwelling with a non-complying internal boundary setback	
2405786900	215199	To establish a dwelling infringing the recession plane and locate a vehicle crossing in a non-complying position	2021-04-30
2405787300	215865	To erect a garage that does not comply with the setback rule	2021-11-18
2405787900	215334	To construct a vehicle crossing in a non-complying position in relation to an intersection	2021-05-11
2405788000	215305	To construct a vehicle crossing with a non-complying intersection setback	2021-05-25
2405788100	215271	To construct a vehicle crossing that does not comply with vehicle crossing setbacks.	2021-04-29



IMPORTANT INFORMATION TO ALL NEW HOME/LAND OWNERS

STREET TREES AND IRRIGATION

The Selwyn District Council would like to make all new home/land owners and their contractors aware of the process of gaining approval to relocate/remove street trees, or alter Council irrigations systems.

In some areas of the Selwyn District, various types of linked dripper irrigation systems are installed to water establishing street trees. In some cases, the system has not been installed very deep in the ground. It is particularly important that any contractors who are going to be excavating within road berms are aware of this and excavate carefully to locate irrigation lines or drippers, or seek assistance from Council as to their presence/location before excavating. Similarly, care should be taken when excavating near street trees to avoid damage to tree roots.

The developer has put a lot of effort into enhancing the streetscape and providing an attractive environment within your subdivision. It is accepted that in some cases when a new home is built, a planted street tree and associated irrigation system may need to be shifted or removed to facilitate vehicle access to the site. Upon formal request, Council will consider giving approval for such changes to the initial planting plan or irrigation system on a case by case basis, after exploring all alternative options available.

Where is has been qualified that trees can be removed or relocated and/or an irrigation system needs to be shifted, then these works are to be organised by Council and/or the Developer and carried out by one of their approved contractors. All costs associated with these works are to be borne by the requesting land owner.

Please be aware, that in some situations, street trees can be removed and landscaping in a subdivision might still be under the management of the developer. In such cases, Council should still be contacted in the first instance, who will forward the request onto the developer for a response.

The following procedure is to be followed by a land owner who is wanting to request removal or relocation of a street tree and/or associated irrigation systems, in order to facilitate vehicle accessto their property.

Requests for the removal or shifting of a tree must be made in writing to the Council Reserves Department stating:

- Street address of the property and the lot number;
- Name of the contact person;
- Contact details;
- Reason for the tree to be removed

On receipt of this formal request, Council staff will assess the following:

- Quality of the tree and whether or not the tree can successfully be moved;
- Whether an irrigation system is present and also needs shifting or decommissioning;
- Any conditions of sale by the developer;
- Any Resource Consent conditions;
- Streetscape theme and amenity value contribution of the tree.

If a tree is not able to be shifted and has to be removed, the landowner may also be required to pay for the cost to plant another tree of the same species and of similar size within the road berm as a replacement.

If an agent of the land owner makes the request to Council, then the agent is deemed to the person responsible for the payment of all expenses relating to this procedure.

CARE FOR ESTABLISHING STREET TREES

Although the Developer and/or Council endeavours to water in newly planted street trees during their initial establishment years, the public is encouraged to assist with watering trees on your road berm. Establishing a tree in an urban environment faces many challenges so give your tree the best chance of reaching its full potential and value.

Follow the simple directions below to help your tree survive.

When should I water?

During the dry summer periods of November – March and if your trees shows signs of drought stress like wilting and upward curling or rolling, browning of leaves, twig and branch dieback.

If you can, avoid watering during the hottest part of the day.

Any method below can be followed once a fortnight while during dry periods

- If you tree has been planted with a piped watering system. Lift the cap pour down 15-20 litres of water and replace the cap to allow the water to them slowly soak into the root zone of the tree.
- If you have in-ground irrigation on your berm lawn, let it run an extra 30 minutes in the zone where you have trees. This will allow the water to penetrate through the turf and thatch and allow more water to soak down to the roots of the tree.
- You can also use a garden hose turned on to a very slow trickle placed 40-90cm from the trunk. Turn the water on to deliver a very slow trickle and let the water soak into the ground for about 2 hours around the tree pit.

Council implements an annual programme of street tree inspections and maintenance throughout the district. Street tree maintenance is the responsibility of the Council, who employs a contractor to provide arboricultural services. It is critical that any other tree maintenance required is undertaken by our appointed contractor to ensure consistency in both quality and tree form.

Please contact us by lodging a Service request if you tree requires any tree maintenance.

Thank you for your assistance and co-operation

Reserves Maintenance Staff **Selwyn District Council**

FENCE DESIGNS THAT WORK

Open style fencing

Open fences often consist of pool fencing along reserves or parks. This type of fencing when being alternated with close-board fencing or plantings to increase privacy.



Benefits are:

- Less potential for graffiti
- Sturdy
- Clearly defines boundary. while providing openness
- Allows for informal passive surveillance
- Can be used to keep the pets/kids in



Best practice design

Use dark colours for fence to merge into landscape. Support and soften open fence

with complementary plantings.





FENCE DESIGNS THAT WORK



This type of fence consists of small or low level fencing that is supported by plantings. Hedges and gardens offer many of the same benefits as taller fences and are cost effective in comparison to enclosed tall fences. They also offer the following advantages:

- Less potential for graffiti
- Perceived extension of property
- Softer appearance to edges that adds to attractive neighbourhoods
- Complementary to the Selwyn context: leafy, green, open
- Can be individually designed to change with the seasons

Best practice design

Continue planting themes from reserves onto your property.

Frame vies from you property out across the park to visually increase the size of your property.

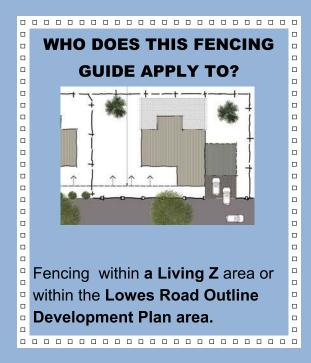


URBAN FENCING



in the Selwyn District

A best practice guide to residential fencing





PUTTING UP A NEW FENCE ?

Fences are more than just physical barriers marking your private property. In whatever shape, form, style or construction, fences play an important role and can:

- Provide security and privacy
- Add to attractive neighbourhood street scenes
- Support creating safe spaces for children
- Assist in keeping pets safe
- Reduce the impact from traffic noise
- Provide wind shelter
- Complement the built form of house & garage

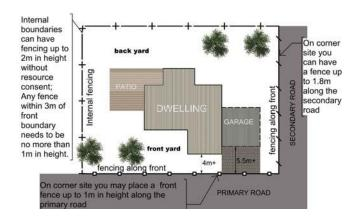
The style one uses for their fencing largely depends on its location and the intended purpose. By choosing a fence style that complies with the CPTED (Crime Prevention through Environmental Design) guidelines and the District Plan rules, one can contribute to a safer, more attractive neighbourhood.

Contrary to common belief, a higher fence doesn't make your property safer. High close-board fences tempt taggers, help burglars to hide their activities from passing foot traffic or neighbours and can cause traffic issues, if positioned on corners. Informal passive surveillance achieved by open views between the street or the reserve and your house promotes safer environments that are ultimately more enjoyable to explore.

Selwyn Council wants to encourage fencing options along the street and reserves that are practical, are attractive and help to reduce crime by increasing surveillance between public and private spaces.

GOOD PRACTICE IN FENCE DESIGN

Rule 4.13 Fencing along the road boundary



Rule 4.13

- ✓ All fencing between the front building façade and the street shall be a max. of 1m in height
- All fencing between the front building façade and a private right of way shall be a max. of 1m in height
- ✓ All fencing between the front building façade and a shared access over which the allotment has legal access shall be a max. of 1m in height

For further examples & information, please contact the Duty Planner on:

Selwyn District Council

Policy and Strategy Team, Environmental Services

Phone: 03 347 2800

GOOD PRACTICE IN FENCE DESIGN


Rule 4.17 Fencing along reserve boundary





Rule 4.17

- ✓ All fencing of any allotment that shares a boundary with a public reserve or a walkway shall be limited to a single fence to be erected within 5m of that boundary and
- ✓ All fencing of any allotment that shares a boundary with a public reserve or a walkway shall be a max. of 1.2m in height and
- All fencing of any allotment that shares a boundary with a public reserve or a walkway shall be at least 50% transparent where it exceeds 1.2m in height



2 Norman Kirk Drive, Rolleston, New Zealand PO Box 90, Rolleston 7643 Telephone (03) 347-2800

Toll-free Darfield (03) 318-8338

Enquiries: accounts.receivable@selwyn.govt.nz

Yoursection FV Limited PO Box 9301 Tower Junction Christchurch 8149 **GST Number:** 53-113-451

Invoice Date: 13/03/2023

Account No: 805925

Order No.

Tax Invoice 191229

Qty Description	Rate	GST	Amount
L230329 13/03/23 : Yoursection FV Ltd : Yoursection FV Limi 2405514301 : Lincoln Rolleston Road			
Land Information Memorandum		32.61	250.00
L	Subtotal		217.39
	GST		32.61

(Please detach and return this portion with your payment)

REMITTANCE ADVICE

Yoursection FV Limited PO Box 9301 Tower Junction Christchurch 8149

 Account No.:
 805925

 Invoice No.:
 191229

 Total Due:
 \$250.00

Amount Enclosed:

Total Amount

Payment can be made by internet banking to the following account: 03 1587 0050000 00.

Please enter your account number in the particulars field, and your invoice number in the code field.

You are welcome to pay your invoice online by visiting our website https://www.selwyn.govt.nz



\$250.00